

لم آش س بر

Language Technology Lab, University of Cambridge

# Which Melbourne? Augmenting Geocoding with Maps

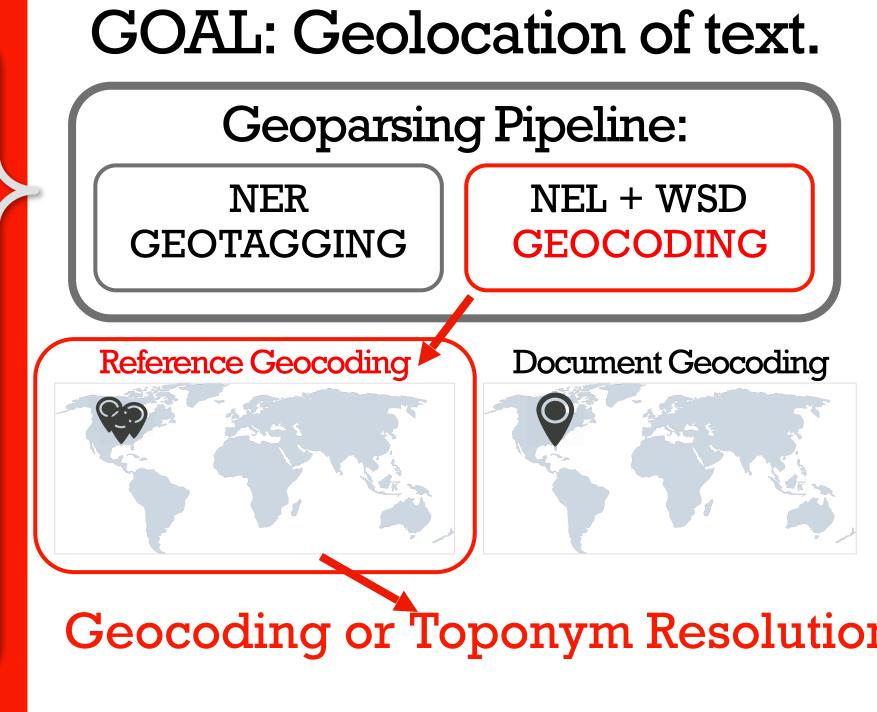
Milan Gritta, Mohammad Taher Pilehvar, Nigel Collier



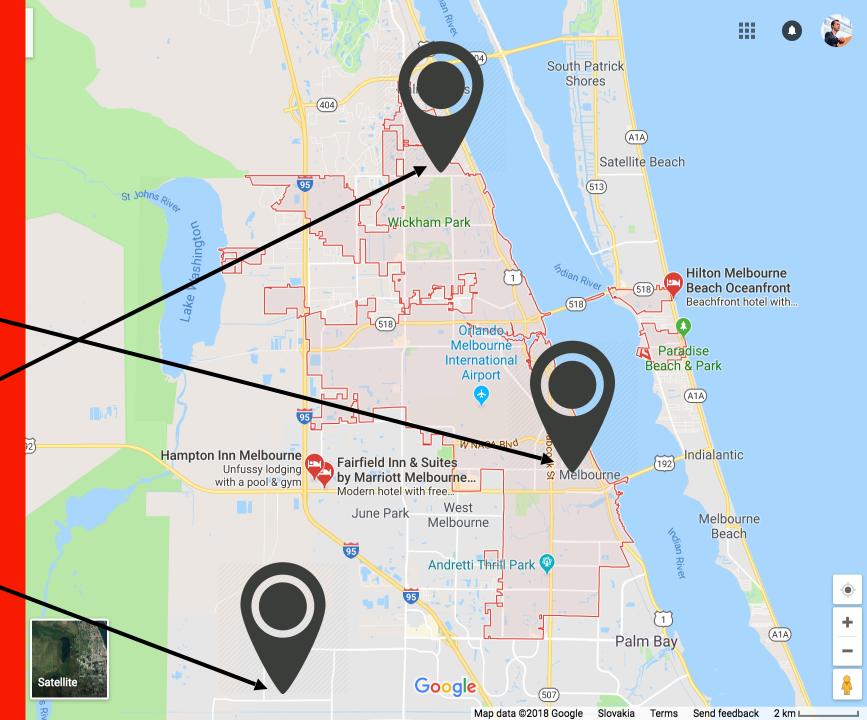








BREAKING NEWS!!! Incident outside Melbourne's Sully's Backstreet Bar. Suspect taken to the Brevard County Jail.

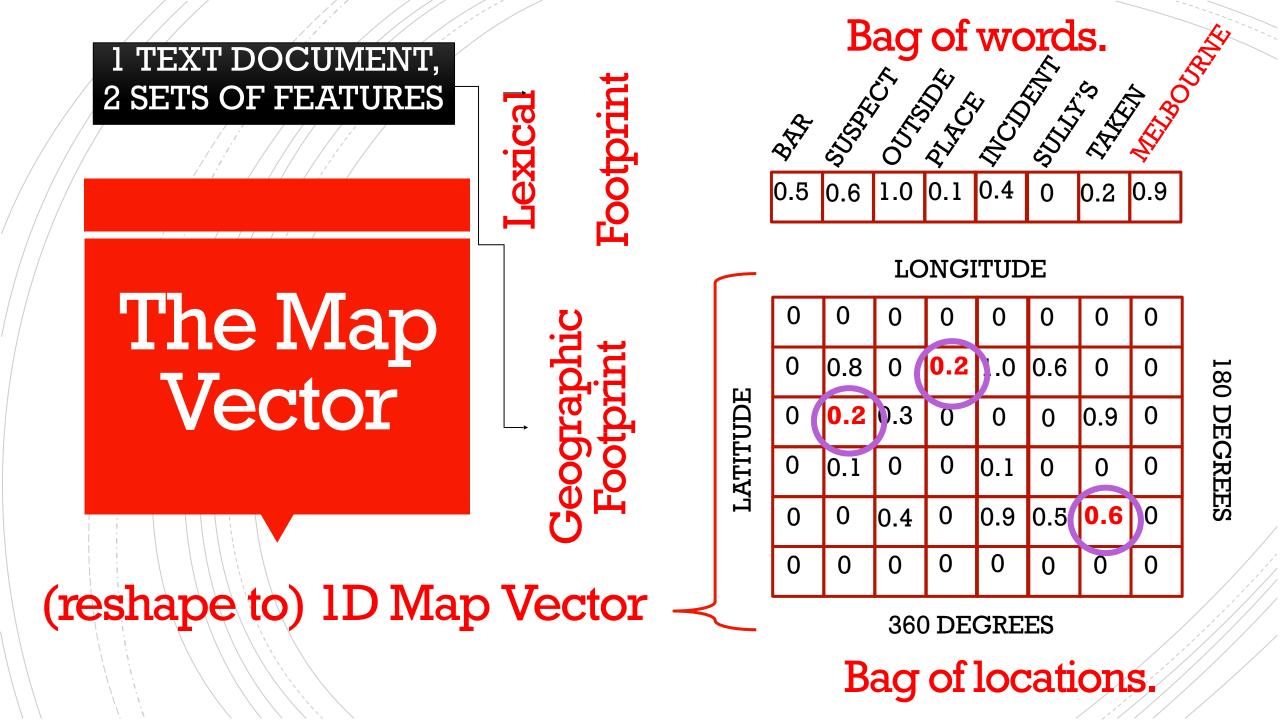


### Background

#### Geoparsing Systems

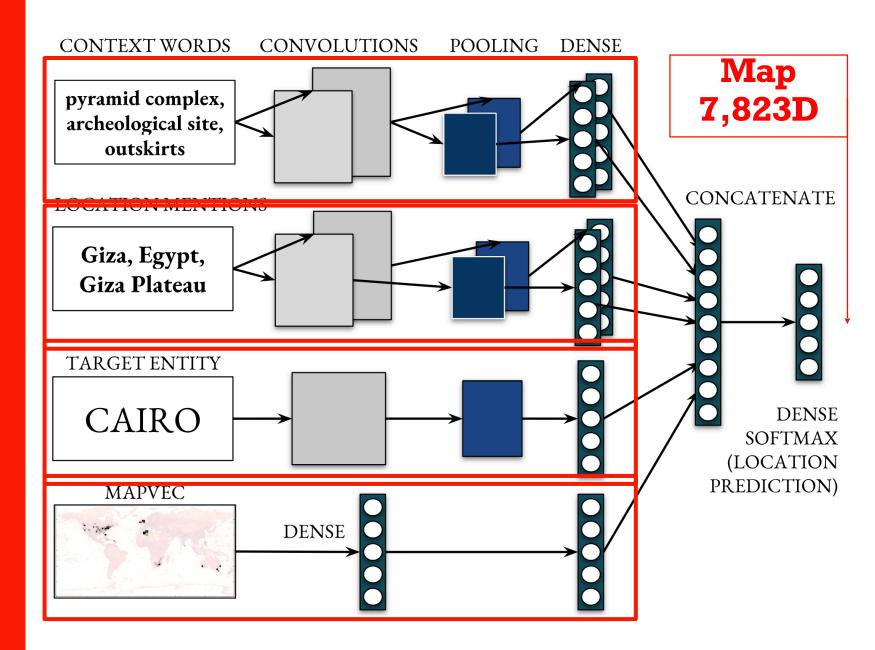
#### **Geocoding similar to WSD but...**

- Ambiguity of toponyms greater (e.g. 10+ Melbournes in the world)
- Contextual clues not adequate :R or missing for small (local) places
- Often difficult for humans to judge
- 50% 75% resolved by population



## **ARTICLE.COM**

The <u>Giza</u> pyramid complex is an archaeological site on the Giza Plateau, on the outskirts of <u>Cairo, Eqypt.</u>



## **Evaluation**

### Datasets

- LOCAL GLOBAL LEXICON (LGL) by (Lieberman et al. 2010) – packaged with our code.
- 588 local news articles from global sources
- 4460 annotated places, Medium Difficulty Test
- WIKIPEDIA TOPONYM RETRIEVAL (WikToR) by (Gritta et al. 2017) – also packaged with our code.
- Wikipedia-based geoparsing of 5,000 articles
- High Difficulty Test, 25,000+ locations in total
- Other corpora available (<u>De Lozier et al. 2010</u>), (<u>Wallgrun et al. 2017</u>), (<u>Buscaldi and Rosso 2008</u>), (<u>De Oliveira et al. 2017</u>), (<u>Mani et al. 2010</u>), (<u>Eisenstein et al. 2010</u>) but issues with cost, scope, annotation, size, type of task, completeness, etc.
- OR RESOURCES NOT PUBLISHED WITH PAPER

## GeoVirus.xml

### New Dataset

DOWNLOAD



- 229 articles (August, September 2017)
- NER/Geotagging and Geocoding
- KEYWORDS: Ebola, Bird Flu, Swine Flu, AIDS, Mad Cow Disease, many more. (Medisys JRC)
- Locations: 2,167, Word Count: 63,205
- https://github.com/milangritta

#### **OVERALL PERFORMANCE COMPARISON**

		Geocoder -	Area Under Curve <sup>†</sup>	Average I	Error <sup>‡</sup>	Accura	cy@161km
Geocoder	System	I	Average				
	Language Features	+ Ma	pVec Features	LGL	WIK	GEO	i i oi ugo
CamCoder	CNN		MLP	0.22	0.33	0.31	0.29
Lexical Only	CNN		—	0.23	0.39	0.33	0.32
MapVec Only	_		MLP	0.25	0.41	0.32	0.33
Context2vec <sup>†</sup>	LSTM		MLP	0.24	0.38	0.33	0.32
Context2vec	LSTM		_	0.27	0.47	0.39	0.38
Random Forest	MapVec features	s only, no le	xical input	0.26	0.36	0.33	0.32
Naive Bayes	MapVec features	s only, no le	xical input	0.28	0.56	0.36	0.40
Population	_	-	_	0.27	0.68	0.32	0.42
		Context2vec	LSTM	_	0.27	0.47 (	).39 0.38
		Random Forest Naive Bayes Population	MapVec features on MapVec features on –	•	0.26 0.28 0.27	0.56 (	0.33 0.32 0.36 0.40 0.32 0.42

	Melbourne + Perth + Newcastle									
	to end a									
GeoViru	IS.XI	nl	2.00	Y	-					26
CONTEXT WORDS CONVOLUTIONS PO pyramid complex, archeological site, outskirts LOCATION MENTIONS						4				
Giza, Egypt, Giza Plateau TARGET ENTITY	EWS	5 <b>F</b> ł	le ]	Ma	рV	<i>l</i> ec	to	r		E
CAIRO CAIRO DENSE SOFTMAX (LOCATION										
MAPVEC PREDICTION)		Area Under Curve <sup>†</sup>			Average Error <sup>‡</sup>			Accuracy@161km		
	Geocoder	LGL	WIK	GEO	LGL	WIK	GEO	LGL	WIK	GEO
	<b>CamCoder</b> Edinburgh	<b>22 (18)</b> 25 (22)	<b>33 (37)</b> 53 (58)	<b>31 (32)</b> 33 (34)	7 ( <b>5</b> ) 8 (8)	<b>11 (9)</b> 31 (30)	<b>3 (3)</b> 5 (4)	<b>76 (83)</b> <b>76</b> (80)	<b>65 (57)</b> 42 (36)	<b>82 (80)</b> 78 (78)
	Yahoo!	34 (35)	44 (53)	40 (44)	6 (5)	23 (25)	3 (3)	72 (75)	52 (39)	70 (65)
	Population	27 (22)	68 (71) 70 (69)	32 ( <b>32</b> )	12(10)	45 (42)	5 (3)	7079		
	CLAVIN GeoTxt	26 (20) 29 (21)	70 (69) 70 (71)	32 (33) 33 (34)	13 (9)	47 (45)	6(5)	68 (80)	16 ( 6) 18 (14)	79 (79)
	Topocluster	38 (36)	63 (66)	NA	12 (8)	38 (35)	NA	63 (71)	2 (20)	NA
	Santos et al.	NA	NA	NA	8	N			de	NA
										///

#### www.DREAM-CDT.ac.uk



#### DATA, RISK & ENVIRONMENTAL ANALYTICAL METHODS



E·S·R·C ECONOMIC & SOCIAL RESEARCH COUNCIL

https://ESRC.ukri.org/

Money enables much Scientific Research.

Thank You!





Language Technology Lab, University of Cambridge

# THANK YOU and CHECKOUT THE PAPER. https://github.com/milangritta

**Questions?** 





